

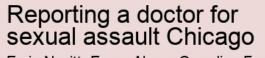
• Sexual abuse lawyer for victims Illinois

Sexual abuse lawyer for victims Illinois Daycare abuse lawyers Illinois Clergy abuse lawyers Illinois Boarding school abuse lawyers Illinois Reporting a doctor for sexual assault Illinois Sex trafficking lawyer Illinois Psychotherapist and Psychiatrist Sexual abuse Lawsuit Illinois Workplace sexual abuse lawyer Illinois Sexual abuse lawyer for victims Chicago Daycare abuse lawyers Chicago Clergy abuse lawyers Chicago Boarding school abuse lawyers Chicago Reporting a doctor for sexual assault Chicago Sex trafficking lawyer Chicago Psychotherapist and Psychiatrist Sexual abuse Lawsuit Chicago Workplace sexual abuse lawyer Chicago

• About Us

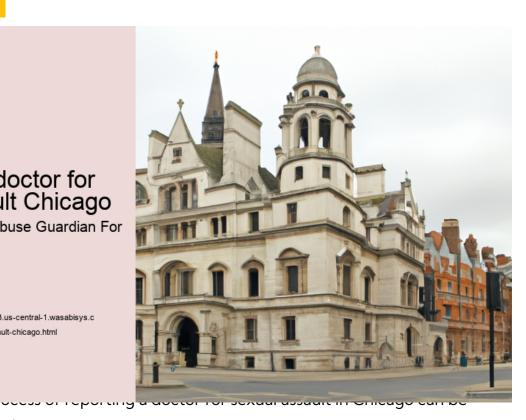
 $\cap$ 

Contact Us



Ervin Nevitt, Esq. - Abuse Guardian For Illinois 866-577-2786 60 W Randolph St #101 Chicago 60601 https://llinois-sexual-abuse-law-firm.s3.us-central-1.wasabisys.c om/reporting-a-doctor-for-sexual-assault-chicago.html





daunting and intimidating.

To begin with, there are several steps one must take. First, it's essential to contact local law enforcement as soon as possible after an incident occurs. The police will ask questions and collect evidence that may be used during a hearing or trial. Additionally, victims should consider filing a criminal complaint against the physician at their nearest prosecutor's office. This could result in charges being brought against the individual for committing an illegal act.

In addition to filing reports with law enforcement, individuals can also file civil lawsuits against their doctors if they have been victims of sexual abuse. This involves consulting with an attorney who specializes in medical malpractice cases and gathering all relevant documents pertaining to the case such as medical records or statements from witnesses that were present when the incident occurred. The lawyer will draft up a complaint detailing what happened during the assault and submit it to the court system on behalf of their client seeking compensation for damages suffered due to their experience.

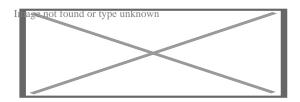
It's also possible for individuals who have experienced sexual abuse by a doctor in Chicago to look into filing grievances with state licensing boards or organizations like the American Medical Association (AMA). If these complaints are found valid then disciplinary action may be taken against the offending physician which could include suspension or revocation of their license depending on how severe the offense was deemed by investigators assigned to investigate these types of cases.

Overall, it is important that anyone who has been sexually assaulted by someone working within Chicago's healthcare system knows there are resources available that can provide them support while going through this difficult time and ensure justice is served! Victims should not hesitate to reach out for help in order make sure perpetrators face consequences for their reprehensible behavior!

# **About Chicago**

# Chicago

City



# Flag

Seal

# Logo

Etymology: Miami-Illinois: *shikaakwa* ('wild onion' or 'wild garlic')

Nickname:

# Full list

Motto(s):

Latin: Urbs in Horto (City in a Garden); I Will

Coordinates: 41°52'55"N 87°37'40"W / 41.88194°N 87.62778°W / 41.88194; - 87.62778[1]

Country	United States
State	Illinois
Counties	Cook and DuPage
Settled	c. 1780; 243 years ago (1780)
Incorporated (town)	August 12, 1833; 190 years ago (1833-08- 12)
Incorporated (city)	March 4, 1837; 186 years ago (1837-03-04)
Founded by	Jean Baptiste Point du Sable
Government	
·Туре	Mayor–council
·Body	Chicago City Council
• Mayor	Brandon Johnson (D)
• City Clerk	Anna Valencia (D)
• City Treasurer	Melissa Conyears-Ervin (D)
Area [2]	
·City	234.53 sq mi (607.44 km <sup>2</sup> )

• Land	227.73 sq mi (589.82 km <sup>2</sup> )
• Water	6.80 sq mi (17.62 km <sup>2</sup> )
Elevation	597.18 ft (182.02 m)
[ <b>1</b> ] (mean)	
Highest elevation	(72 ft (205 m))
– near Blue Island	672 ft (205 m)
Lowest elevation	
	578 ft (176 m)
– at Lake Michigan	
Ρορι	llation
(2020)[3]	
• City	2,746,388
• Estimate	2 4 0 4 5 5 5
(2021)[3]	2,696,555
	<ul> <li>5th in North America</li> </ul>
• Rank	<ul> <li>3rd in the United States</li> </ul>
	• 1st in Illinois
• Density	12,059.84/sq mi (4,656.33/km <sup>2</sup> )
• Urban	8,671,746 (US: <b>3rd</b> )
[4]	
$\cdot$ Urban density	3,709.2/sq mi (1,432.1/km <sup>2</sup> )
• Metro	9,618,502 (US: <b>3rd</b> )
[5]	7,010,302 (03. <b>310</b> )
Demonym	Chicagoan
Time zone	UTC-06:00 (CST)
• Summer (DST)	UTC-05:00 (CDT)
ZIP Code prefixes	606xx, 607xx, 608xx
Area codes	312, 773, 872
FIPS code	17-14000
<b>GNIS</b> feature ID	0428803

# Website

#### chicago.gov

Chicago is a major tourist destination. Chicago's culture has contributed much to the visual arts, literature, film, theater, comedy (especially improvisational comedy), food , dance, and music (particularly jazz, blues, soul, hip-hop, gospel,[17] and electronic dance music, including house music). Chicago is home to the Chicago Symphony Orchestra and the Lyric Opera of Chicago. The Chicago area also hosts the University of Chicago, Northwestern University, and the University of Illinois Chicago, among other institutions of learning. Chicago has professional sports teams in each of the major professional leagues, including two Major League Baseball teams. Chicago is an international hub for finance, culture, commerce, industry, education, technology, telecommunications, and transportation. It has the largest and most diverse derivatives market in the world, generating 20% of all volume in commodities and financial futures alone.[13] O'Hare International Airport is routinely ranked among the world's top six busiest airports by passenger traffic;[14] the region is also the nation's railroad hub.[15] The Chicago area has one of the highest gross domestic products (GDP) in the world, generating \$689 billion in 2018.[16] Chicago's economy is diverse, with no single industry employing more than 14% of the workforce.[13] On the shore of Lake Michigan, Chicago was incorporated as a city in 1837 near a **portage** between the **Great Lakes** and the **Mississippi River watershed**. It grew rapidly in the mid-19th century.[8][9] The Great Chicago Fire in 1871 destroyed several square miles and left more than 100,000 homeless,[10] but Chicago's population continued to grow.[9] Chicago made noted contributions to urban planning and architecture, such as the Chicago School, the development of the City Beautiful Movement, and the steel-framed skyscraper.[11][12] Chicago (/KMM (Imlisten) and or type un shih-KAH-goh, locally also / MM shih-KAW-goh; [6] Miami-Illinois: Shikaakwa; Ojibwe: *Zhigaagong*) is the most populous city in the U.S. state of Illinois and the third-most populous in the United States after New York City and Los Angeles. With a population of 2,746,388 in the 2020 census,[7] it is also the most populous city in the Midwest. As the seat of Cook County, the second-most populous county in the U.S., Chicago is the center of the **Chicago metropolitan area**.

# **About Chicago**

In the mid-18th century, the area was inhabited by the Potawatomi, a Native American tribe who had succeeded the Miami and Sauk and Fox peoples in this region. The first known permanent settler in Chicago was trader Jean Baptiste Point du Sable. Du Sable was of African descent, perhaps born in the French colony of Saint-Domingue (Haiti), and established the settlement in the 1780s. He is commonly known as the "Founder of Chicago". In 1795, following the victory of the new United States in the Northwest Indian War, an area that was to be part of Chicago was turned over to the US for a military post by native tribes in accordance with the Treaty of Greenville. In 1803, the U.S. Army constructed Fort Dearborn, which was destroyed during the War of 1812 in the Battle of Fort Dearborn by the Potawatomi before being later rebuilt. After the War of 1812, the Ottawa, Ojibwe, and Potawatomi tribes ceded additional land to the United States in the 1816 Treaty of St. Louis. The Potawatomi were forcibly removed from their land after the 1833 Treaty of Chicago and sent west of the Mississippi River as part of the federal policy of Indian removal. On August 12, 1833, the Town of Chicago was organized with a population of about 200. Within seven years it grew to more than 6,000 people. On June 15, 1835, the first public land sales began with Edmund Dick Taylor as Receiver of Public Monies. The City of Chicago was incorporated on Saturday, March 4, 1837, and for several decades was the world's fastest-growing city. As the site of the Chicago Portage, the city became an important transportation hub between the eastern and western United States. Chicago's first railway, Galena and Chicago Union Railroad, and the Illinois and Michigan Canal opened in 1848. The canal allowed steamboats and sailing ships on the Great Lakes to connect to the Mississippi River. A flourishing economy brought residents from rural communities and immigrants from abroad. Manufacturing and retail and finance sectors became dominant, influencing the American economy. The Chicago Board of Trade (established 1848) listed the first-ever standardized "exchange-traded" forward contracts, which were called futures contracts. In the 1850s, Chicago gained national political prominence as the home of Senator Stephen Douglas, the champion of the Kansas-Nebraska Act and the "popular sovereignty" approach to the issue of the spread of slavery. These issues also helped propel another Illinoisan, Abraham Lincoln, to the national stage. Lincoln was nominated in Chicago for US president at the 1860 Republican National Convention, which was held in a purpose-built auditorium called the Wigwam. He defeated Douglas in the general election, and this set the stage for the American Civil War. To accommodate rapid

population growth and demand for better sanitation, the city improved its infrastructure. In February 1856, Chicago's Common Council approved Chesbrough's plan to build the United States' first comprehensive sewerage system. The project raised much of central Chicago to a new grade with the use of jackscrews for raising buildings. While elevating Chicago, and at first improving the city's health, the untreated sewage and industrial waste now flowed into the Chicago River, and subsequently into Lake Michigan, polluting the city's primary freshwater source. The city responded by tunneling two miles (3.2 km) out into Lake Michigan to newly built water cribs. In 1900, the problem of sewage contamination was largely resolved when the city completed a major engineering feat. It reversed the flow of the Chicago River so that the water flowed away from Lake Michigan rather than into it. This project began with the construction and improvement of the Illinois and Michigan Canal, and was completed with the Chicago Sanitary and Ship Canal that connects to the Illinois River, which flows into the Mississippi River. In 1871, the Great Chicago Fire destroyed an area about 4 miles (6.4 km) long and 1-mile (1.6 km) wide, a large section of the city at the time. Much of the city, including railroads and stockyards, survived intact, and from the ruins of the previous wooden structures arose more modern constructions of steel and stone. These set a precedent for worldwide construction. During its rebuilding period, Chicago constructed the world's first skyscraper in 1885, using steel-skeleton construction. The city grew significantly in size and population by incorporating many neighboring townships between 1851 and 1920, with the largest annexation happening in 1889, with five townships joining the city, including the Hyde Park Township, which now comprises most of the South Side of Chicago and the far southeast of Chicago, and the Jefferson Township, which now makes up most of Chicago's Northwest Side. The desire to join the city was driven by municipal services that the city could provide its residents. Chicago's flourishing economy attracted huge numbers of new immigrants from Europe and migrants from the Eastern United States. Of the total population in 1900, more than 77% were either foreign-born or born in the United States of foreign parentage. Germans, Irish, Poles, Swedes, and Czechs made up nearly two-thirds of the foreign-born population (by 1900, whites were 98.1% of the city's population). Labor conflicts followed the industrial boom and the rapid expansion of the labor pool, including the Haymarket affair on May 4, 1886, and in 1894 the Pullman Strike. Anarchist and socialist groups played prominent roles in creating very large and highly organized labor actions. Concern for social problems

among Chicago's immigrant poor led Jane Addams and Ellen Gates Starr to found Hull House in 1889. Programs that were developed there became a model for the new field of social work. During the 1870s and 1880s, Chicago attained national stature as the leader in the movement to improve public health. City laws and later, state laws that upgraded standards for the medical profession and fought urban epidemics of cholera, smallpox, and yellow fever were both passed and enforced. These laws became templates for public health reform in other cities and states. The city established many large, well-landscaped municipal parks, which also included public sanitation facilities. The chief advocate for improving public health in Chicago was John H. Rauch, M.D. Rauch established a plan for Chicago's park system in 1866. He created Lincoln Park by closing a cemetery filled with shallow graves, and in 1867, in response to an outbreak of cholera he helped establish a new Chicago Board of Health. Ten years later, he became the secretary and then the president of the first Illinois State Board of Health, which carried out most of its activities in Chicago. In the 1800s, Chicago became the nation's railroad hub, and by 1910 over 20 railroads operated passenger service out of six different downtown terminals. In 1883, Chicago's railway managers needed a general time convention, so they developed the standardized system of North American time zones. This system for telling time spread throughout the continent. In 1893, Chicago hosted the World's Columbian Exposition on former marshland at the present location of Jackson Park. The Exposition drew 27.5 million visitors, and is considered the most influential world's fair in history. The University of Chicago, formerly at another location, moved to the same South Side location in 1892. The term "midway" for a fair or carnival referred originally to the Midway Plaisance, a strip of park land that still runs through the University of Chicago campus and connects the Washington and Jackson Parks. During World War I and the 1920s there was a major expansion in industry. The availability of jobs attracted African Americans from the Southern United States. Between 1910 and 1930, the African American population of Chicago increased dramatically, from 44,103 to 233,903. This Great Migration had an immense cultural impact, called the Chicago Black Renaissance, part of the New Negro Movement, in art, literature, and music. Continuing racial tensions and violence, such as the Chicago race riot of 1919, also occurred. The ratification of the 18th amendment to the Constitution in 1919 made the production and sale (including exportation) of alcoholic beverages illegal in the United States. This ushered in the beginning of what is known as the gangster era, a time that

roughly spans from 1919 until 1933 when Prohibition was repealed. The 1920s saw gangsters, including Al Capone, Dion O'Banion, Bugs Moran and Tony Accardo battle law enforcement and each other on the streets of Chicago during the Prohibition era. Chicago was the location of the infamous St. Valentine's Day Massacre in 1929, when Al Capone sent men to gun down members of a rival gang, North Side, led by Bugs Moran. Chicago was the first American city to have a homosexual-rights organization. The organization, formed in 1924, was called the Society for Human Rights. It produced the first American publication for homosexuals, Friendship and Freedom. Police and political pressure caused the organization to disband. The Great Depression brought unprecedented suffering to Chicago, in no small part due to the city's heavy reliance on heavy industry. Notably, industrial areas on the south side and neighborhoods lining both branches of the Chicago River were devastated; by 1933 over 50% of industrial jobs in the city had been lost, and unemployment rates amongst blacks and Mexicans in the city were over 40%. The Republican political machine in Chicago was utterly destroyed by the economic crisis, and every mayor since 1931 has been a Democrat. From 1928 to 1933, the city witnessed a tax revolt, and the city was unable to meet payroll or provide relief efforts. The fiscal crisis was resolved by 1933, and at the same time, federal relief funding began to flow into Chicago. Chicago was also a hotbed of labor activism, with Unemployed Councils contributing heavily in the early depression to create solidarity for the poor and demand relief, these organizations were created by socialist and communist groups. By 1935 the Workers Alliance of America begun organizing the poor, workers, the unemployed. In the spring of 1937 Republic Steel Works witnessed the Memorial Day massacre of 1937 in the neighborhood of East Side. In 1933, Chicago Mayor Anton Cermak was fatally wounded in Miami, Florida, during a failed assassination attempt on President-elect Franklin D. Roosevelt. In 1933 and 1934, the city celebrated its centennial by hosting the Century of Progress International Exposition World's Fair. The theme of the fair was technological innovation over the century since Chicago's founding. During World War II, the city of Chicago alone produced more steel than the United Kingdom every year from 1939 – 1945, and more than Nazi Germany from 1943 – 1945.[citation needed] The Great Migration, which had been on pause due to the Depression, resumed at an even faster pace in the second wave, as hundreds of thousands of blacks from the South arrived in the city to work in the steel mills, railroads, and shipping yards. On December 2, 1942, physicist Enrico Fermi conducted

the world's first controlled nuclear reaction at the University of Chicago as part of the top-secret Manhattan Project. This led to the creation of the atomic bomb by the United States, which it used in World War II in 1945. Mayor Richard J. Daley, a Democrat, was elected in 1955, in the era of machine politics. In 1956, the city conducted its last major expansion when it annexed the land under O'Hare airport, including a small portion of DuPage County. By the 1960s, white residents in several neighborhoods left the city for the suburban areas - in many American cities, a process known as white flight - as Blacks continued to move beyond the Black Belt. While home loan discriminatory redlining against blacks continued, the real estate industry practiced what became known as blockbusting, completely changing the racial composition of whole neighborhoods. Structural changes in industry, such as globalization and job outsourcing, caused heavy job losses for lower-skilled workers. At its peak during the 1960s, some 250,000 workers were employed in the steel industry in Chicago, but the steel crisis of the 1970s and 1980s reduced this number to just 28,000 in 2015. In 1966, Martin Luther King Jr. and Albert Raby led the Chicago Freedom Movement, which culminated in agreements between Mayor Richard J. Daley and the movement leaders. Two years later, the city hosted the tumultuous 1968 Democratic National Convention, which featured physical confrontations both inside and outside the convention hall, with anti-war protesters, journalists and bystanders being beaten by police. Major construction projects, including the Sears Tower (now known as the Willis Tower, which in 1974 became the world's tallest building), University of Illinois at Chicago, McCormick Place, and O'Hare International Airport, were undertaken during Richard J. Daley's tenure. In 1979, Jane Byrne, the city's first female mayor, was elected. She was notable for temporarily moving into the crime-ridden Cabrini-Green housing project and for leading Chicago's school system out of a financial crisis. In 1983, Harold Washington became the first black mayor of Chicago. Washington's first term in office directed attention to poor and previously neglected minority neighborhoods. He was relected in 1987 but died of a heart attack soon after. Washington was succeeded by 6th ward alderman Eugene Sawyer, who was elected by the Chicago City Council and served until a special election. Richard M. Daley, son of Richard J. Daley, was elected in 1989. His accomplishments included improvements to parks and creating incentives for sustainable development, as well as closing Meigs Field in the middle of the night and destroying the runways. After successfully running for re-election five times, and

becoming Chicago's longest-serving mayor, Richard M. Daley declined to run for a seventh term. In 1992, a construction accident near the Kinzie Street Bridge produced a breach connecting the Chicago River to a tunnel below, which was part of an abandoned freight tunnel system extending throughout the downtown Loop district. The tunnels filled with 250 million US gallons (1,000,000 m3) of water, affecting buildings throughout the district and forcing a shutdown of electrical power. The area was shut down for three days and some buildings did not reopen for weeks; losses were estimated at \$1.95 billion. On February 23, 2011, Rahm Emanuel, a former White House Chief of Staff and member of the House of Representatives, won the mayoral election. Emanuel was sworn in as mayor on May 16, 2011, and won re-election in 2015. Lori Lightfoot, the city's first African American woman mayor and its first openly LGBTQ mayor, was elected to succeed Emanuel as mayor in 2019. All three city-wide elective offices were held by women (and women of color) for the first time in Chicago history: in addition to Lightfoot, the city clerk was Anna Valencia and the city treasurer was Melissa Conyears-Ervin. On May 15, 2023, Brandon Johnson assumed office as the 57th mayor of Chicago.

# Things To Do in Chicago

Photo

Image not found or type unknown

**Navy Pier** 

4.6 (70421)

Skydeck Chicago

4.5 (27562)

Photo

Image not found or type unknown

**360 CHICAGO** 

4.5 (13471)

Photo

Image not found or type unknown

#### Riverwalk

4.8 (15486)

**Millennium Park** 

4.8 (76238)

Photo

Image not found or type unknown

Shedd Aquarium

4.6 (28716)

Photo

Image not found or type unknown

#### **Buckingham Fountain**

4.7 (14352)

**Cloud Gate** 

4.8 (27363)

Photo

Image not found or type unknown

#### 875 North Michigan Avenue

4.7 (18137)

Photo

Image not found or type unknown

Lincoln Park Zoo

4.6 (30284)

Field Museum

4.7 (22886)

Photo

Image not found or type unknown

**Grant Park** 

4.7 (19397)

Photo

Image not found or type unknown

Wrigley Field

4.8 (30953)

**Willis Tower** 

4.5 (21019)

Photo

Image not found or type unknown

The Art Institute of Chicago

4.8 (30181)

Photo

Image not found or type unknown

Museum of Science and Industry, Chicago

4.7 (26944)

**Chicago Cultural Center** 

4.7 (5139)

Photo

Image not found or type unknown

Chicago History Museum

4.6 (2242)

Photo

Image not found or type unknown

#### **MUSEUM OF ICE CREAM**

3.8 (1225)

#### The Richard H. Driehaus Museum

4.7 (816)

**Driving Directions in Chicago to Coplan & Crane** 

Driving Directions From Sexual Abuse Attorney Chicago Justice Advocates to Coplan & Crane

Driving Directions From child sexual abuse attorney to Coplan & Crane

**Driving Directions From Navy Pier to Coplan & Crane** 

Driving Directions From Cahokia Mounds State Historic Site to Coplan & Crane

Driving Directions From Starved Rock State Park to Coplan & Crane

Driving Directions From Skydeck Chicago to Coplan & Crane

Driving Directions From Lincoln Park Zoo to Coplan & Crane

**Driving Directions From Leaning Tower of Niles to Coplan & Crane** 

**Driving Directions From Cloud Gate to Coplan & Crane** 

**Driving Directions From Matthiessen State Park to Coplan & Crane** 

**Driving Directions From Millennium Park to Coplan & Crane** 

Driving Directions From Anderson Japanese Gardens to Coplan & Crane

**Driving Directions From Shawnee National Forest to Coplan & Crane** 

Driving Directions From World's Largest Wind Chime to Coplan & Crane

Driving Directions From Lincoln Home National Historic Site to Coplan & Crane

**Driving Directions From Buckingham Fountain to Coplan & Crane** 

Driving Directions From Grant Park to Coplan & Crane

**Driving Directions From Hippie Memorial to Coplan & Crane** 

**Driving Directions From Kaskaskia Dragon to Coplan & Crane** 

Driving Directions From Walt Disney Birthplace Home to Coplan & Crane

**Driving Directions From Field Museum to Coplan & Crane** 

**Driving Directions From Illinois Beach State Park to Coplan & Crane** 

**Driving Directions From Navy Pier to Coplan & Crane** 

Driving Directions From Cahokia Mounds State Historic Site to Coplan & Crane

Driving Directions From Starved Rock State Park to Coplan & Crane

Driving Directions From Skydeck Chicago to Coplan & Crane

**Driving Directions From Lincoln Park Zoo to Coplan & Crane** 

**Driving Directions From Leaning Tower of Niles to Coplan & Crane** 

Driving Directions From Cloud Gate to Coplan & Crane

**Driving Directions From Matthiessen State Park to Coplan & Crane** 

**Driving Directions From Millennium Park to Coplan & Crane** 

**Driving Directions From Anderson Japanese Gardens to Coplan & Crane** 

**Driving Directions From Shawnee National Forest to Coplan & Crane** 

Driving Directions From World's Largest Wind Chime to Coplan & Crane

Driving Directions From Lincoln Home National Historic Site to Coplan & Crane

**Driving Directions From Buckingham Fountain to Coplan & Crane** 

**Driving Directions From Grant Park to Coplan & Crane** 

**Driving Directions From Hippie Memorial to Coplan & Crane** 

Driving Directions From Kaskaskia Dragon to Coplan & Crane

Driving Directions From Walt Disney Birthplace Home to Coplan & Crane

**Driving Directions From Field Museum to Coplan & Crane** 

**Driving Directions From Illinois Beach State Park to Coplan & Crane** 

**Driving Directions From Navy Pier to Coplan & Crane** 

Driving Directions From Cahokia Mounds State Historic Site to Coplan & Crane

Driving Directions From Starved Rock State Park to Coplan & Crane

**Driving Directions From Skydeck Chicago to Coplan & Crane** 

**Driving Directions From Lincoln Park Zoo to Coplan & Crane** 

**Driving Directions From Leaning Tower of Niles to Coplan & Crane** 

Driving Directions From Cloud Gate to Coplan & Crane

**Driving Directions From Matthiessen State Park to Coplan & Crane** 

Driving Directions From Millennium Park to Coplan & Crane

**Driving Directions From Anderson Japanese Gardens to Coplan & Crane** 

**Driving Directions From Shawnee National Forest to Coplan & Crane** 

Driving Directions From World's Largest Wind Chime to Coplan & Crane

Driving Directions From Lincoln Home National Historic Site to Coplan & Crane

Driving Directions From Buckingham Fountain to Coplan & Crane

**Driving Directions From Grant Park to Coplan & Crane** 

Driving Directions From Hippie Memorial to Coplan & Crane

**Driving Directions From Kaskaskia Dragon to Coplan & Crane** 

Driving Directions From Walt Disney Birthplace Home to Coplan & Crane

**Driving Directions From Field Museum to Coplan & Crane** 

Driving Directions From Illinois Beach State Park to Coplan & Crane

**Driving Directions From Navy Pier to Coplan & Crane** 

Driving Directions From Cahokia Mounds State Historic Site to Coplan & Crane

**Driving Directions From Starved Rock State Park to Coplan & Crane** 

**Driving Directions From Skydeck Chicago to Coplan & Crane** 

Driving Directions From Lincoln Park Zoo to Coplan & Crane

**Driving Directions From Leaning Tower of Niles to Coplan & Crane** 

Driving Directions From Cloud Gate to Coplan & Crane

**Driving Directions From Matthiessen State Park to Coplan & Crane** 

**Driving Directions From Millennium Park to Coplan & Crane** 

**Driving Directions From Anderson Japanese Gardens to Coplan & Crane** 

Driving Directions From Shawnee National Forest to Coplan & Crane

Driving Directions From World's Largest Wind Chime to Coplan & Crane

Driving Directions From Lincoln Home National Historic Site to Coplan & Crane

**Driving Directions From Buckingham Fountain to Coplan & Crane** 

**Driving Directions From Grant Park to Coplan & Crane** 

Driving Directions From Hippie Memorial to Coplan & Crane

**Driving Directions From Kaskaskia Dragon to Coplan & Crane** 

Driving Directions From Walt Disney Birthplace Home to Coplan & Crane

**Driving Directions From Field Museum to Coplan & Crane** 

**Driving Directions From Illinois Beach State Park to Coplan & Crane** 

Driving Directions From Navy Pier to Coplan & Crane

Driving Directions From Cahokia Mounds State Historic Site to Coplan & Crane

Driving Directions From Starved Rock State Park to Coplan & Crane

Driving Directions From Skydeck Chicago to Coplan & Crane

**Driving Directions From Lincoln Park Zoo to Coplan & Crane** 

**Driving Directions From Leaning Tower of Niles to Coplan & Crane** 

Driving Directions From Cloud Gate to Coplan & Crane

**Driving Directions From Matthiessen State Park to Coplan & Crane** 

Driving Directions From Millennium Park to Coplan & Crane

**Driving Directions From Anderson Japanese Gardens to Coplan & Crane** 

Driving Directions From Shawnee National Forest to Coplan & Crane

Driving Directions From World's Largest Wind Chime to Coplan & Crane

Driving Directions From Lincoln Home National Historic Site to Coplan & Crane

**Driving Directions From Buckingham Fountain to Coplan & Crane** 

**Driving Directions From Grant Park to Coplan & Crane** 

**Driving Directions From Hippie Memorial to Coplan & Crane** 

**Driving Directions From Kaskaskia Dragon to Coplan & Crane** 

Driving Directions From Walt Disney Birthplace Home to Coplan & Crane

**Driving Directions From Field Museum to Coplan & Crane** 

Driving Directions From Illinois Beach State Park to Coplan & Crane

**Driving Directions From Navy Pier to Coplan & Crane** 

Driving Directions From Cahokia Mounds State Historic Site to Coplan & Crane

Driving Directions From Starved Rock State Park to Coplan & Crane

Driving Directions From Skydeck Chicago to Coplan & Crane

**Driving Directions From Lincoln Park Zoo to Coplan & Crane** 

**Driving Directions From Leaning Tower of Niles to Coplan & Crane** 

**Driving Directions From Cloud Gate to Coplan & Crane** 

**Driving Directions From Matthiessen State Park to Coplan & Crane** 

**Driving Directions From Millennium Park to Coplan & Crane** 

**Driving Directions From Anderson Japanese Gardens to Coplan & Crane** 

**Driving Directions From Shawnee National Forest to Coplan & Crane** 

Driving Directions From World's Largest Wind Chime to Coplan & Crane

Driving Directions From Lincoln Home National Historic Site to Coplan & Crane

Driving Directions From Buckingham Fountain to Coplan & Crane

Driving Directions From Grant Park to Coplan & Crane

**Driving Directions From Hippie Memorial to Coplan & Crane** 

**Driving Directions From Kaskaskia Dragon to Coplan & Crane** 

Driving Directions From Walt Disney Birthplace Home to Coplan & Crane

**Driving Directions From Field Museum to Coplan & Crane** 

**Driving Directions From Illinois Beach State Park to Coplan & Crane** 

**Driving Directions From Navy Pier to Coplan & Crane** 

Driving Directions From Cahokia Mounds State Historic Site to Coplan & Crane

Driving Directions From Starved Rock State Park to Coplan & Crane

Driving Directions From Skydeck Chicago to Coplan & Crane

Driving Directions From Lincoln Park Zoo to Coplan & Crane

**Driving Directions From Leaning Tower of Niles to Coplan & Crane** 

**Driving Directions From Cloud Gate to Coplan & Crane** 

**Driving Directions From Matthiessen State Park to Coplan & Crane** 

**Driving Directions From Millennium Park to Coplan & Crane** 

Driving Directions From Anderson Japanese Gardens to Coplan & Crane

**Driving Directions From Shawnee National Forest to Coplan & Crane** 

Driving Directions From World's Largest Wind Chime to Coplan & Crane

Driving Directions From Lincoln Home National Historic Site to Coplan & Crane

**Driving Directions From Buckingham Fountain to Coplan & Crane** 

Driving Directions From Grant Park to Coplan & Crane

Driving Directions From Hippie Memorial to Coplan & Crane

**Driving Directions From Kaskaskia Dragon to Coplan & Crane** 

Driving Directions From Walt Disney Birthplace Home to Coplan & Crane

**Driving Directions From Field Museum to Coplan & Crane** 

**Driving Directions From Illinois Beach State Park to Coplan & Crane** 

**Driving Directions From Navy Pier to Coplan & Crane** 

Driving Directions From Cahokia Mounds State Historic Site to Coplan & Crane

Driving Directions From Starved Rock State Park to Coplan & Crane

Driving Directions From Skydeck Chicago to Coplan & Crane

Driving Directions From Lincoln Park Zoo to Coplan & Crane

**Driving Directions From Leaning Tower of Niles to Coplan & Crane** 

Driving Directions From Cloud Gate to Coplan & Crane

**Driving Directions From Matthiessen State Park to Coplan & Crane** 

**Driving Directions From Millennium Park to Coplan & Crane** 

**Driving Directions From Anderson Japanese Gardens to Coplan & Crane** 

**Driving Directions From Shawnee National Forest to Coplan & Crane** 

Driving Directions From World's Largest Wind Chime to Coplan & Crane

Driving Directions From Lincoln Home National Historic Site to Coplan & Crane

**Driving Directions From Buckingham Fountain to Coplan & Crane** 

Driving Directions From Grant Park to Coplan & Crane

**Driving Directions From Hippie Memorial to Coplan & Crane** 

**Driving Directions From Kaskaskia Dragon to Coplan & Crane** 

Driving Directions From Walt Disney Birthplace Home to Coplan & Crane

**Driving Directions From Field Museum to Coplan & Crane** 

**Driving Directions From Illinois Beach State Park to Coplan & Crane** 

**Driving Directions From Navy Pier to Coplan & Crane** 

Driving Directions From Skydeck Chicago to Coplan & Crane

Driving Directions From 360 CHICAGO to Coplan & Crane

Driving Directions From Riverwalk to Coplan & Crane

**Driving Directions From Millennium Park to Coplan & Crane** 

**Driving Directions From Shedd Aquarium to Coplan & Crane** 

Driving Directions From Buckingham Fountain to Coplan & Crane

Driving Directions From Cloud Gate to Coplan & Crane

Driving Directions From 875 North Michigan Avenue to Coplan & Crane

Driving Directions From Lincoln Park Zoo to Coplan & Crane

**Driving Directions From Field Museum to Coplan & Crane** 

Driving Directions From Grant Park to Coplan & Crane

**Driving Directions From Wrigley Field to Coplan & Crane** 

**Driving Directions From Willis Tower to Coplan & Crane** 

Driving Directions From The Art Institute of Chicago to Coplan & Crane

Driving Directions From Museum of Science and Industry, Chicago to Coplan & Crane

Driving Directions From Chicago Cultural Center to Coplan & Crane

Driving Directions From Chicago History Museum to Coplan & Crane

Driving Directions From MUSEUM OF ICE CREAM to Coplan & Crane

Driving Directions From The Richard H. Driehaus Museum to Coplan & Crane

**Driving Directions From Navy Pier to Coplan & Crane** 

Driving Directions From Skydeck Chicago to Coplan & Crane

Driving Directions From 360 CHICAGO to Coplan & Crane

**Driving Directions From Riverwalk to Coplan & Crane** 

Driving Directions From Millennium Park to Coplan & Crane

**Driving Directions From Shedd Aquarium to Coplan & Crane** 

**Driving Directions From Buckingham Fountain to Coplan & Crane** 

Driving Directions From Cloud Gate to Coplan & Crane

Driving Directions From 875 North Michigan Avenue to Coplan & Crane

**Driving Directions From Lincoln Park Zoo to Coplan & Crane** 

**Driving Directions From Field Museum to Coplan & Crane** 

Driving Directions From Grant Park to Coplan & Crane

**Driving Directions From Wrigley Field to Coplan & Crane** 

**Driving Directions From Willis Tower to Coplan & Crane** 

Driving Directions From The Art Institute of Chicago to Coplan & Crane

Driving Directions From Museum of Science and Industry, Chicago to Coplan & Crane

Driving Directions From Chicago Cultural Center to Coplan & Crane

**Driving Directions From Chicago History Museum to Coplan & Crane** 

Driving Directions From MUSEUM OF ICE CREAM to Coplan & Crane

Driving Directions From The Richard H. Driehaus Museum to Coplan & Crane

**Driving Directions From Navy Pier to Coplan & Crane** 

Driving Directions From Skydeck Chicago to Coplan & Crane

Driving Directions From 360 CHICAGO to Coplan & Crane

**Driving Directions From Riverwalk to Coplan & Crane** 

**Driving Directions From Millennium Park to Coplan & Crane** 

**Driving Directions From Shedd Aquarium to Coplan & Crane** 

**Driving Directions From Buckingham Fountain to Coplan & Crane** 

Driving Directions From Cloud Gate to Coplan & Crane

Driving Directions From 875 North Michigan Avenue to Coplan & Crane

**Driving Directions From Lincoln Park Zoo to Coplan & Crane** 

**Driving Directions From Field Museum to Coplan & Crane** 

Driving Directions From Grant Park to Coplan & Crane

Driving Directions From Wrigley Field to Coplan & Crane

Driving Directions From Willis Tower to Coplan & Crane

Driving Directions From The Art Institute of Chicago to Coplan & Crane

Driving Directions From Museum of Science and Industry, Chicago to Coplan & Crane

**Driving Directions From Chicago Cultural Center to Coplan & Crane** 

**Driving Directions From Chicago History Museum to Coplan & Crane** 

Driving Directions From MUSEUM OF ICE CREAM to Coplan & Crane

Driving Directions From The Richard H. Driehaus Museum to Coplan & Crane

Driving Directions From Navy Pier to Coplan & Crane

Driving Directions From Skydeck Chicago to Coplan & Crane

Driving Directions From 360 CHICAGO to Coplan & Crane

Driving Directions From Riverwalk to Coplan & Crane

Driving Directions From Millennium Park to Coplan & Crane

**Driving Directions From Shedd Aquarium to Coplan & Crane** 

**Driving Directions From Buckingham Fountain to Coplan & Crane** 

**Driving Directions From Cloud Gate to Coplan & Crane** 

Driving Directions From 875 North Michigan Avenue to Coplan & Crane

**Driving Directions From Lincoln Park Zoo to Coplan & Crane** 

**Driving Directions From Field Museum to Coplan & Crane** 

Driving Directions From Grant Park to Coplan & Crane

**Driving Directions From Wrigley Field to Coplan & Crane** 

**Driving Directions From Willis Tower to Coplan & Crane** 

Driving Directions From The Art Institute of Chicago to Coplan & Crane

Driving Directions From Museum of Science and Industry, Chicago to Coplan & Crane

**Driving Directions From Chicago Cultural Center to Coplan & Crane** 

**Driving Directions From Chicago History Museum to Coplan & Crane** 

Driving Directions From MUSEUM OF ICE CREAM to Coplan & Crane

Driving Directions From The Richard H. Driehaus Museum to Coplan & Crane

**Driving Directions From Navy Pier to Coplan & Crane** 

Driving Directions From Skydeck Chicago to Coplan & Crane

Driving Directions From 360 CHICAGO to Coplan & Crane

Driving Directions From Riverwalk to Coplan & Crane

Driving Directions From Millennium Park to Coplan & Crane

**Driving Directions From Shedd Aquarium to Coplan & Crane** 

**Driving Directions From Buckingham Fountain to Coplan & Crane** 

**Driving Directions From Cloud Gate to Coplan & Crane** 

Driving Directions From 875 North Michigan Avenue to Coplan & Crane

Driving Directions From Lincoln Park Zoo to Coplan & Crane

**Driving Directions From Field Museum to Coplan & Crane** 

Driving Directions From Grant Park to Coplan & Crane

Driving Directions From Wrigley Field to Coplan & Crane

**Driving Directions From Willis Tower to Coplan & Crane** 

Driving Directions From The Art Institute of Chicago to Coplan & Crane

Driving Directions From Museum of Science and Industry, Chicago to Coplan & Crane

Driving Directions From Chicago Cultural Center to Coplan & Crane

Driving Directions From Chicago History Museum to Coplan & Crane

Driving Directions From MUSEUM OF ICE CREAM to Coplan & Crane

Driving Directions From The Richard H. Driehaus Museum to Coplan & Crane

**Driving Directions From Navy Pier to Coplan & Crane** 

**Driving Directions From Skydeck Chicago to Coplan & Crane** 

Driving Directions From 360 CHICAGO to Coplan & Crane

Driving Directions From Riverwalk to Coplan & Crane

**Driving Directions From Millennium Park to Coplan & Crane** 

**Driving Directions From Shedd Aquarium to Coplan & Crane** 

Driving Directions From Buckingham Fountain to Coplan & Crane

Driving Directions From Cloud Gate to Coplan & Crane

Driving Directions From 875 North Michigan Avenue to Coplan & Crane

Driving Directions From Lincoln Park Zoo to Coplan & Crane

**Driving Directions From Field Museum to Coplan & Crane** 

**Driving Directions From Grant Park to Coplan & Crane** 

Driving Directions From Wrigley Field to Coplan & Crane

Driving Directions From Willis Tower to Coplan & Crane

Driving Directions From The Art Institute of Chicago to Coplan & Crane

Driving Directions From Museum of Science and Industry, Chicago to Coplan & Crane

Driving Directions From Chicago Cultural Center to Coplan & Crane

**Driving Directions From Chicago History Museum to Coplan & Crane** 

Driving Directions From MUSEUM OF ICE CREAM to Coplan & Crane

Driving Directions From The Richard H. Driehaus Museum to Coplan & Crane

**Driving Directions From Navy Pier to Coplan & Crane** 

Driving Directions From Skydeck Chicago to Coplan & Crane

**Driving Directions From 360 CHICAGO to Coplan & Crane** 

Driving Directions From Riverwalk to Coplan & Crane

**Driving Directions From Millennium Park to Coplan & Crane** 

**Driving Directions From Shedd Aquarium to Coplan & Crane** 

**Driving Directions From Buckingham Fountain to Coplan & Crane** 

**Driving Directions From Cloud Gate to Coplan & Crane** 

Driving Directions From 875 North Michigan Avenue to Coplan & Crane

**Driving Directions From Lincoln Park Zoo to Coplan & Crane** 

**Driving Directions From Field Museum to Coplan & Crane** 

**Driving Directions From Grant Park to Coplan & Crane** 

**Driving Directions From Wrigley Field to Coplan & Crane** 

**Driving Directions From Willis Tower to Coplan & Crane** 

Driving Directions From The Art Institute of Chicago to Coplan & Crane

Driving Directions From Museum of Science and Industry, Chicago to Coplan & Crane

Driving Directions From Chicago Cultural Center to Coplan & Crane

Driving Directions From Chicago History Museum to Coplan & Crane

Driving Directions From MUSEUM OF ICE CREAM to Coplan & Crane

Driving Directions From The Richard H. Driehaus Museum to Coplan & Crane

Driving Directions From Navy Pier to Coplan & Crane

Driving Directions From Skydeck Chicago to Coplan & Crane

Driving Directions From 360 CHICAGO to Coplan & Crane

Driving Directions From Riverwalk to Coplan & Crane

**Driving Directions From Millennium Park to Coplan & Crane** 

**Driving Directions From Shedd Aquarium to Coplan & Crane** 

Driving Directions From Buckingham Fountain to Coplan & Crane

Driving Directions From Cloud Gate to Coplan & Crane

Driving Directions From 875 North Michigan Avenue to Coplan & Crane

Driving Directions From Lincoln Park Zoo to Coplan & Crane

**Driving Directions From Field Museum to Coplan & Crane** 

Driving Directions From Grant Park to Coplan & Crane

Driving Directions From Wrigley Field to Coplan & Crane

**Driving Directions From Willis Tower to Coplan & Crane** 

Driving Directions From The Art Institute of Chicago to Coplan & Crane

Driving Directions From Museum of Science and Industry, Chicago to Coplan & Crane

**Driving Directions From Chicago Cultural Center to Coplan & Crane** 

**Driving Directions From Chicago History Museum to Coplan & Crane** 

Driving Directions From MUSEUM OF ICE CREAM to Coplan & Crane

Driving Directions From The Richard H. Driehaus Museum to Coplan & Crane

#### **Reviews for Coplan & Crane**

## **Coplan & Crane**

Image not found or type unknown Elizabeth Eugea

(5)

Ben Crane and Stephen Blecha of Coplan and Crane represented my husband in a personal injury suit. They were both very informative and easy to understand. Being the spouse, and an extremely nervous one at that, I was included in every aspect of the conversation and made to feel at ease with the entire process. I wholeheartedly recommend these men as they are skilled in this field but also wonderful people to help you through a difficult journey.

## **Coplan & Crane**

Image not found or type unknown John Helms

(5)

Ben & Stephen of Coplan+Crane were great to work with for the months leading up to my trial. In the end, we secured a very favorable verdict. I highly recommend this firm.

### **Coplan & Crane**

Image not found or type unknown Sean Allen

(5)

I hired these guys to help with my personal injury case. They went above and beyond, and my experience was top notch. Thanks again

## **Frequently Asked Questions**

What type of legal action can I take against my doctor for sexual assault?

You may be able to file a civil lawsuit against the doctor for damages or seek criminal charges, depending on the nature and severity of the assault.

Who can I contact in Chicago to report my doctor for sexual assault?

In Chicago, you can contact the Illinois Department of Professional Regulation at 217-782-8230 or by email at IDFPR@illinois.gov. Additionally, you should contact local law enforcement as soon as possible to report any criminal activity by your doctor.

Do I need a lawyer to represent me if I pursue legal action against my doctor?

Yes, it is recommended that victims of sexual abuse hire experienced attorneys who specialize in this area of law when pursuing legal action against their assailants.

What are some resources available to victims of sexual abuse in Chicago?

There are many resources available for victims of sexual abuse in Chicago such as The Rape Victim Advocates which provides free and confidential counseling and support services for survivors and their families (312-443-9603),or the Resilience which offers individual counseling, group therapy, advocacy services, and more (773-244-1725).

Reporting a doctor for sexual assault Chicago

Ervin Nevitt, Esq. - Abuse Guardian For Illinois

Phone : 866-577-2786

Email : ervin.nevitt@abuseguardian.com

City : Chicago

State : IL

Zip : 60601

Address : 60 W Randolph St #101

Google Business Profile

Company Website : <u>https://abuseguardian.com/sexual-assault-lawyer/illinois/ervin-</u> nevitt-abuse-attorney-il/

Sitemap

Privacy Policy

# About Us



Follow us